


Wiltshire Council LOCAL DEVELOPMENT SCHEME











1. Introduction	1
2. The Wiltshire Development Plan	2
3. Overall programme for development plan document preparation	13
4. Supporting information	16
APPENDIX A: Document Profiles	19
GLOSSARY	21

1. Introduction

- 1.1 The Planning and Compulsory Purchase Act 2004 as amended by the Localism Act 2011 requires the Council to prepare and maintain a Local Development Scheme (LDS). The Wiltshire LDS identifies the Development Plan Documents (DPDs) prioritised for production by Wiltshire Council and the timetable for their preparation that will, when complete, together with other adopted documents, comprise the Local Plan for Wiltshire. It also sets out neighbourhood plans that form part of the development plan for Wiltshire as well as those at an advanced stage of preparation.
- 1.2 The LDS is required to be kept up to date and was last reviewed in July 2020. That version reflected the production of the Wiltshire Local Plan¹ Review to accommodate a further round of public consultation in 2020 and a separate DPD for Gypsies and Travellers in advance of the Local Plan Review. It reaffirmed the Council's commitment to review minerals and waste policies, setting out details of the review process.
- 1.3 Since July 2020, Council resources continued to be redeployed as part of its response to COVID-19 and the consultations programmed for late 2020 were delayed until early 2021. The consultation response on the Local Plan Review was reported to Cabinet on 29 June 2021, when it was resolved that further work be undertaken to review key parts of the evidence base including testing the level of housing need and distribution of growth. The timetables for preparing both the Wiltshire Local Plan Review and DPD for Gypsies and Travellers have been affected. This version of the LDS reflects this.
- 1.4 This review of the LDS continues to address ongoing joint working with Swindon Borough Council. The Council has prepared its first iteration of a Statement of Common Ground (SOCG) with Swindon Borough Council, which is in the process of being updated. This acknowledged that, as reported in previous LDSs in the light of revisions to the National Planning Policy Framework, there is no need to prepare a Joint Spatial Framework. The SOCG will continue to evolve during the preparation of both authorities' respective Local Plans.
- 1.5 The LDS does not include a timetable for the preparation of individual neighbourhood plans as the timing and delivery of these are the responsibility of the 'qualifying bodies' which, in Wiltshire, is generally the parish councils. However, the LDS does provide a summary of those plans that have been made and which now form part of the development plan and identifies those that have progressed significantly to at least

_

¹ While the Wiltshire Core Strategy was being prepared changes in Government advice resulted in a change of terminology and content of council wide plans. Specifically, the term 'Core Strategy' was replaced by 'Local Plan' in the National Planning Policy Framework. To avoid confusion the title 'Wiltshire Core Strategy' was retained until it was adopted. However, it is appropriate to now adopt the new terminology as, in line with the National Planning Policy Framework, the review will bring into it the development management policies currently referred to as 'saved policies of the former District Councils'

submission stage at the time of writing (Nov 2020).

2. The Wiltshire Development Plan

Existing Development Plan

- 2.1 Section 38 (6) of the Planning and Compulsory Purchase Act and Section 70 (2) of the Town and Country Planning Act 1990 states that planning applications must be determined in accordance with the development plan unless material considerations indicate otherwise. The development plan comprises DPDs prepared by Wiltshire Council as local planning authority and made (adopted) Neighbourhood Plans prepared by parish and town councils within Wiltshire. Policies within the documents listed in Table 1 and 2 below currently form the development plan for Wiltshire (and Swindon²).
- 2.2 The Wiltshire Core Strategy replaced many of the 'saved' policies within the former North Wiltshire Local Plan 2011, the Kennet Local Plan 2011, the West Wiltshire District Plan First Alteration 2011 and the Salisbury Local Plan 2011, as well as some policies within the West Wiltshire Leisure and Recreation DPD. The remaining extant policies from these documents are listed at Appendix D of the Wiltshire Core Strategy and these will be replaced as part of the Local Plan Review.

Table 1: Wiltshire Development Plan - Development Plan Documents, November 2021

Document	Area Covered	Status
Wiltshire Housing Site Allocations Plan (adopted February 2020)	Wiltshire council area (excluding Principal Settlement of Chippenham)	Current policy. Sets out additional site allocations for housing across Wiltshire to improve supply in the plan period to 2026. In addition, the document addresses settlement boundaries.
Chippenham Site Allocations Plan (adopted May 2017)	Chippenham (principal settlement)	Current policy. Sets out the sites and details of development to accommodate strategic growth options for Chippenham in accordance with Core Policy 10 of the Wiltshire Core Strategy.

_

 $^{^{2}}$ Wiltshire Council and Swindon Borough Council have prepared minerals and waste local plans on a joint basis

Document	Area Covered	Status	
Wiltshire Core Strategy (adopted January 2015)	Wiltshire Council	Current policy. Sets out the spatial vision, objectives and strategy for the spatial development of Wiltshire and strategic policies and proposals to deliver the vision setting out principles of development for the county to 2026, including strategic site allocations.	
Wiltshire and Swindon Waste Site Allocations Local Plan (adopted February 2013)	Wiltshire Council and Swindon Borough	Current policy. Presents a framework of sites to accommodate future waste management uses and facilities for the period up to 2026	
Wiltshire and Swindon Aggregate Minerals Site Allocations Local Plan	Wiltshire Council and Swindon Borough	Current policy. Identifies seven sites for future sand and gravel working for the period up to 2026	
Wiltshire and Swindon Waste Development Control Policies DPD (adopted September	Wiltshire Council and Swindon Borough	Current policy. Sets out generic policies to assist in determining planning applications for waste development.	
Wiltshire and Swindon Minerals Development Control Policies DPD (adopted September 2009)	Wiltshire Council and Swindon Borough	Current policy. Sets out generic policies to assist in determining planning applications for minerals development.	
Wiltshire and Swindon Waste Core Strategy (adopted June 2009)	Wiltshire Council and Swindon Borough	Current policy. Sets out the spatial vision, strategic objectives and strategy covering waste provision up to 2026 including the strategic policies and proposals to deliver the vision.	
Wiltshire and Swindon Minerals Core Strategy (adopted July 2009)	Wiltshire Council area and Swindon Borough	Current policy. Sets out the spatial vision, strategic objectives and strategy covering minerals provision up to 2026 including the strategic policies and proposals to deliver the vision.	
West Wiltshire Leisure and Recreation DPD (adopted February 2009)	Former West Wiltshire district area	Provides additional recreational policies for the West Wiltshire area for the period up until 2016. Certain policies have been replaced by the Wiltshire Core Strategy. Remaining policies are 'saved' and will be replaced by policies in future DPDs.	

Document	Area Covered	Status
North Wiltshire Local Plan (adopted April 2006)	Former North Wiltshire district area	Certain policies continue to be 'saved' until replaced by policies in a subsequent DPD.
Kennet Local Plan 2011 (adopted June 2004)	Former Kennet district area	Certain policies continue to be 'saved' until replaced by policies in a subsequent DPD.
West Wiltshire District Plan First Alteration 2011 (adopted June 2004)	Former West Wiltshire district area	Certain policies continue to be saved until replaced by policies in a subsequent DPD.
Salisbury Local Plan 2011 (adopted June 2003)	Former Salisbury district area	Certain policies continue to be saved until replaced by policies in a subsequent DPD.
Wiltshire and Swindon Minerals Local Plan (adopted November 2001)	Wiltshire council and Swindon Borough	One saved policy (Policy 35: Preferred Areas for Sharp Sand and Gravel) remains extant.

Table 2: Wiltshire Development Plan - Made Neighbourhood Plans, November 2021

Document	Area covered	Plan period
Lyneham and Bradenstoke Neighbourhood Development Plan	Lyneham and Bradenstoke Parish	Covers the period 2020 to 2030
Made October 2021		
The Southwick Neighbourhood Development Plan	Southwick Parish	Covers the period 2018 to 2036
Made October 2021		
Broad Chalke Neighbourhood Plan	Broad Chalke Parish	Covers the period 2019 to 2026
Made July 2021		
West Ashton Neighbourhood Development Plan	West Ashton Parish	Covers the period 2018 to 2026
Made June 2021		
Crudwell Neighbourhood Plan	Crudwell Parish	Covers the period 2019 to 2026
Made May 2021		
Hindon Neighbourhood Development Plan	Hindon Parish	Covers the period 2019 to 2036
Made May 2021		
Joint Melksham Neighbourhood Plan	Melksham Without Parish and Melksham	Covers the period 2020 to 2026
Made May 2021	Town Council	
Lydiard Millicent Neighbourhood Plan	Lydiard Millicent Parish	Covers the period 2018 to 2036
Made May 2021		

Market Lavington Neighbourhood Development Plan Made May 2021	Market Lavington Parish	Covers the period 2018 to 2026
North Bradley Neighbourhood Plan Made May 2021	North Bradley Parish	Covers the period 2018 to 2026
Seagry Parish Neighbourhood Plan Made May 2021	Seagry Parish	Covers the period 2019 to 2036
Seend Parish Neighbourhood Plan Made May 2021	Seend Parish	Covers the period 2020 to 2030
The Winterbournes Neighbourhood Plan Made May 2021	Winterbourne Parish	Covers the period 2019 to 2036
Tockenham Neighbourhood Plan Made May 2021	Tockenham Parish	Covers the period 2019 to 2026
Corsham Neighbourhood Plan Made November 2019	Corsham Town	Covers the period 2016 to 2026
Tisbury and West Tisbury Neighbourhood Development Plan Made November 2019	Parishes of Tisbury and West Tisbury	Covers the period 2019 to 2036
Hullavington Neighbourhood Development Plan Made September 2019	Hullavington Parish	Covers the period 2016 to 2026
Chirton and Conock Neighbourhood Plan Made August 2019	Chirton and Conock Parish	Covers the period 2018 to 2026

West Lavington Neighbourhood Plan Made June 2019	West Lavington Parish	Covers the period 2017 to 2026
Sherston Neighbourhood Plan Made May 2019	Sherston Parish	Covers the period 2006 to 2026
Oaksey Neighbourhood Plan Made April 2019	Oaksey Parish	Covers the period 2018 to 2026
Hilperton Neighbourhood Development Plan Made November 2018	Hilperton Parish	Covers the period 2017 to 2026
Purton Neighbourhood Plan Made November 2018	Purton Parish	Covers the period 2017 to 2026
Burbage Neighbourhood Development Plan Made July 2018	Burbage Parish	Covers the period 2017 to 2026
Royal Wootton Bassett Neighbourhood Development Plan Made April 2018	Royal Wootton Bassett Parish	Covers the period 2017 to 2026
Christian Malford Neighbourhood Development Plan Made March 2018	Christian Malford Parish	Covers the period 2015 to 2035
Cricklade Neighbourhood Plan Made March 2018	Cricklade Parish	Covers the period up to 2026
Bremhill Parish Neighbourhood Plan Made February 2018	Bremhill Parish	Covers the period 2016 to 2030

Calne Community Neighbourhood Plan Made February 2018	Town of Calne and Parish of Calne Without	Covers the period 2016 to 2026	
Wootton Rivers Neighbourhood Development Plan	Wootton Rivers Parish	Covers the period 2017 to 2026	
Made January 2018			
Great Somerford (incorporating Startley) Neighbourhood Plan	Great Somerford Parish including Startley	Covers the period 2016 to 2026	
Made November 2017	Startiey		
Bradford-on-Avon Neighbourhood Plan Made October 2017	Bradford-on-Avon Parish	Covers the period 2013 to 2026	
INIGGO OCIODEI 2017			
Langley Burrell Parish Neighbourhood Development Plan	Langley Burrell Parish	Covers the period 2016 to 2026	
Made October 2017			
Ashton Keynes Neighbourhood Plan	Ashton Keynes Parish	Covers the period 2015 to 2026	
Made May 2017		2020	
Idmiston Parish Council Neighbourhood Plan	Idmiston Parish	Covers the period 2015 to 2026	
Made April 2017			
Urchfont, Wedhampton and Lydeway Neighbourhood Plan	Urchfont Parish	Covers the period 2015 to 2026	
Made April 2017			
Downton Neighbourhood Plan	Downton Parish	Covers the period 2016 to	
Made January 2017		2026	
Holt Neighbourhood Plan	Holt Parish	Covers the period 2016 to 2026	
Made January 2017			
Potterne Neighbourhood Plan Made January 2017	Potterne Parish	Covers the period 2016 to 2026	

Warminster Neighbourhood Plan Made November 2016	Warminster parish	Covers the period 2015 to 2026.
Compton Bassett Neighbourhood Plan Made May 2016	Compton Bassett Parish	Covers the period 2015 to 2030
Devizes Area Neighbourhood Plan Made December 2015	Devizes Town. Bishops Cannings Parish and Roundway (part)	Covers the period 2015 to 2026
Freshford and Limpley Stoke Neighbourhood Plan Made November 2015	Freshford and Limpley Stoke Parishes	Covers the period 2014 to 2039
Pewsey Neighbourhood Development Plan Made June 2015	Pewsey Parish	Covers the period 2006 to 2026
Malmesbury Neighbourhood Plan Made February 2015	Malmesbury Town, St Paul Malmesbury Without and Brokenborough Parishes	Covers the period 2014 to 2026

Development plan documents in preparation

2.3 The DPDs that are under preparation are summarised in Table 3, with more detailed information in Appendix A and a summary of the overall programme in Section 3.

Table 3: Development Plan Documents in preparation

Document	Area Covered	Anticipated adoption date	Comments
	Covereu	adoption date	

Wiltshire Local Plan Review DPD	Wiltshire council area	End Quarter 4 2023	A review and roll forward of the housing and employment requirements in the Wiltshire Core Strategy to relate to the period 2016 to 2036 and to maintain consistency with national planning policy. It will refine certain policies to assist in the determination of planning applications, a key area being a review of all remaining saved policies from previous district local plans, policies for town centres and recreation.
Gypsies and Travellers DPD	Wiltshire council area	Quarter 2 2023	This document will be informed by a Gypsy and Traveller accommodation assessment to identify needs to 2036 and sites to meet identified needs. It will focus on a review of Wiltshire Core Strategy Core Policy 47 'Meeting the needs of Gypsies and Travellers'

- 2.4 The Wiltshire Local Plan Review DPD will provide the strategic context for development up to 2036 and determine the level and direction for future growth. It will include the allocation of range of sites to meet the identified need for homes and jobs, a review of existing development management policies, and strategic guidance for the preparation of neighbourhood plans. The scope of the plan is explained further in the Wiltshire Local Plan document profile at Appendix A. The scope of the review has been amended to exclude the needs of Gypsies and Travellers, which will be addressed through a separate DPD. The timetable for the Local Plan reflects the additional stage of consultation undertaken early 2021 that built on the targeted consultation undertaken during 2019. This sought views on an emerging spatial strategy (the scale and distribution of growth across the County), as well as planning for the rural areas and how climate change matters should be addressed in the plan. See Local Plan Review Wiltshire Council for further information.
- 2.5 In the light of the Gypsy and Traveller Accommodation Assessment produced in 2020 and the Council's monitoring of provision, it is also intended to prepare a separate Gypsies and Travellers DPD rather than incorporating Gypsies and Travellers needs into the wider Local Plan Review. This will provide for more certainty for the travelling community and allow for their needs to be addressed ahead of the wider Local Plan. It will focus on Core Policy 47 of the Core Strategy. For clarification, accommodation needs of persons residing in houseboats is intended to be addressed in the Local

Plan³. Consultation was undertaken on the Gypsies and Travellers Plan alongside consultation on the Wiltshire Local Plan Review early 2021. See <u>Gypsy and Travellers</u> <u>- planning - Wiltshire Council</u> for further information.

2.6 There is also the need for ongoing joint working with Swindon Borough Council, to ensure consistency of approach.

Joint Working with Swindon Borough Council

- 2.7 In accordance with Section 33A of the Planning and Compulsory Purchase Act 2004 (as amended) neighbouring local authorities must engage with each other constructively, actively and on an ongoing basis in any process by means of which development plan documents are prepared. This is termed the 'duty to cooperate'.
- 2.8 As set out in previous LDSs, the revised National Planning Policy Framework (NPPF) requires local authorities to "maintain one or more statements of common ground, documenting the cross-boundary matters being addressed and progress in cooperating to address these" (paragraph 27). The accompanying Planning Practice Guidance outlines what a Statement of Common Ground should contain and explains that it should be "maintained on an on-going basis throughout the plan making process".
- 2.9 A statement of common ground can identify matters that are agreed, yet to be agreed, or further information that is required before matters can be agreed. It will identify those areas where cooperation is required to deliver the strategic policies of both authorities.
- 2.10 A Statement of Common Ground has been prepared between Wiltshire and Swindon Borough Councils to confirm the extent of joint working between the two authorities, and includes agreement that:
 - Based on current evidence, the proposed housing and employment needs for Swindon Borough Council and Wiltshire Council can be accommodated within each authority's boundaries; and
 - (ii) Further information is needed to understand transport implications of the emerging development strategies of both plans to identify infrastructure provision to support growth.
- 2.11 The Statement of Common Ground is subject to ongoing review and updated as necessary to reflect changing circumstances.

Joint working with Neighbouring Authorities and Communities

_

³ As per 1985 House Act (as amended)

2.12 As well as Swindon Borough Council, there are also ongoing discussions with other neighbouring authorities to understand the implications of planning for growth in our respective areas. These cross-boundary discussions will be reflected in Statements of Common Ground as appropriate to identify how the duty to cooperate has been carried out.

Minerals and Waste Planning

- 2.13 As outlined in Table 1, Wiltshire Council and Swindon Borough Council have successfully cooperated in the preparation and adoption of Minerals and Waste Development Plan Documents. This LDS reaffirms Wiltshire Council's commitment to review the policies within these plans to identify whether existing policies need to be amended or replaced, particularly in terms of their continued conformity with national policy.
- 2.14 As reflected in the previous LDS, the review process will consider:
 - conformity of policies with the National Planning Policy Framework, including National Planning Policy for Waste;
 - the effectiveness of policies against indicators in the Development Plan Documents;
 - updated information about delivery of land allocations, quantities of waste and capacity to manage waste within Swindon and Wiltshire; and
 - the Local Aggregate Assessment of demand for and supply of aggregates in the area.

If as a result of completing the review process, in co-operation with Swindon Borough Council, it is considered necessary to update the minerals and/or waste plans, either in full or in part, then the LDS will be updated to introduce new plans.

Emerging Neighbourhood Plans

- 2.15 Neighbourhood planning is popular across Wiltshire. At the time of writing (end of October 2021), 88 Neighbourhood Areas have been formally designated for the purposes of preparing a neighbourhood plan; and 45 plans within Wiltshire had been 'made' (adopted). These are listed in Table 2 above together with a Community Right to Build Order in Cherhill.
- 2.16 Neighbourhood plans that have had decision statements issued and are awaiting a referendum can be given significant weight in decision-making, so far as the plan is

material to the application^{4 5}.

- 2.17 The following neighbourhood development plans are at an advanced stage of preparation having been submitted to Wiltshire Council for consultation and examination⁶ (they have reached the Regulation 16 stage of plan preparation or beyond)⁶. Following successful examination and referendum, neighbourhood plans can be 'made' at which point they will also form part of the development plan for Wiltshire:
 - Colerne Neighbourhood Plan 2021-36 (at examination)
 - Marlborough Area Neighbourhood Plan 2021-36 (at examination)
 - West Tytherley and West Dean 2021-35 (at examination)

3. Overall programme for development plan document preparation

- 3.1 The overall programme for the preparation of DPDs, including significant milestones, is summarised in the following chart. **Appendix A** includes profiles for each document.
- 3.2 Each DPD document follows a similar process:
 - (i) Public consultation on the scope of plan
 - (ii) Plan preparation (including evidence gathering and informal consultation)
 - (iii) Publication of the plan for pre-submission consultation (i.e. before submission to the Secretary of State) and preparation for submission
 - (iv) Submission to the Secretary of State
 - (v) Examination (including hearings and receipt of Inspectors report)
 - (vi) Adoption
- 3.3 An important milestone for each document is the point at which the document is submitted to the Secretary of State. Critical to maintaining progress in relation to each document is the role of Cabinet and Full Council. Cabinet provides Member approval to progress key stages of plan preparation and authorise consultation procedures. Full

-

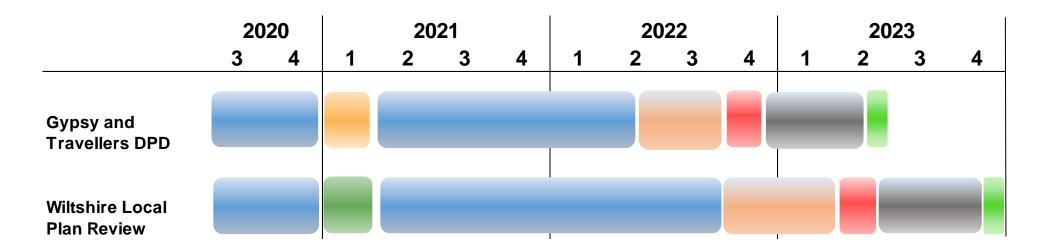
⁴ The National Planning Practice Guidance states that 'Where the local planning authority has issued a decision statement (as set out under Regulation 18 of the Neighbourhood Planning (General) Regulations 2012) detailing its intention to send a neighbourhood plan to referendum, that plan can be given significant weight in decision-making, so far as the plan is material to the application.' (Planning Practice Guidance, Neighbourhood Planning, Paragraph 107, 13th May 2020 https://www.gov.uk/guidance/neighbourhood-planning--2#covid-19)

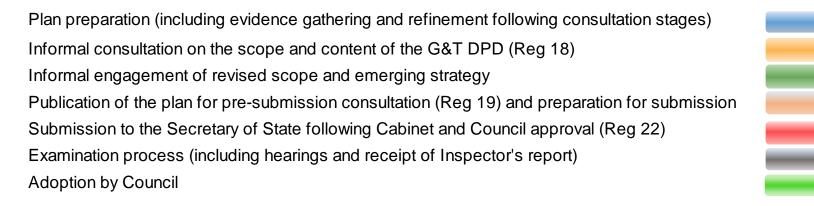
⁵ Position at November 2021

⁶ Regulation 16 of the Neighbourhood Planning (General) Regulations 2012 requires the local planning authority to as soon as possible after receiving a plan proposal to publicise the plan on their website and in such other manner as they consider is likely to bring the proposal to the attention of people who live, work or carry on business in the neighbourhood area and include details on how to make representations on the plan over a period not less than 6 weeks.

Council is required to approve a DPD for submission to the Secretary of State and finally adopt the plan as required by the Council's constitution and legislative requirements.

Table 4: Summary programme for development plan document production





4. Supporting information

Implementing the Wiltshire Core Strategy

- 4.1 The Wiltshire Core Strategy was adopted in January 2015 it will remain adopted policy for Wiltshire until adoption of the Wiltshire Local Plan Review currently envisaged by end 2023. To support the continuing implementation of the Core Strategy there are other projects that have been completed. These are:
 - (i) Infrastructure Delivery Plan (IDP) 3 sets out detailed guidance on what infrastructure will need to be provided to support planned development. Completed December 2016. This will be reviewed as part of the Local Plan with published updates as part of the ongoing consultation, as appropriate. Viability assessment will be an important part of plan making to understand the deliverability of infrastructure alongside development.
 - (ii) Community Infrastructure Levy Charging Schedule⁷ sets out the type and scale of contributions that will be required to help provide the infrastructure to support development, based on the Infrastructure Delivery Plan and Wiltshire Core Strategy. **Approved May 2015**⁸. The charging and collection of CIL are regularly monitored. This will be reviewed alongside the preparation of the Local Plan.
 - (iii) The Wiltshire Infrastructure Funding Statement includes an Infrastructure List (replaces the Regulation 123 List) and sets out the infrastructure that the Council may fund, in whole or in part, by the Community Infrastructure Levy. Wiltshire's first Statement was published on the Council's website in **December 2020**.

The Community Infrastructure Levy (Amendment) (England) (No. 2) Regulations 2019 has replaced the Regulation 123 Lists with annual Infrastructure Funding Statements, which set out how much money has been raised through developer contributions (both through CIL and section 106 obligations) and how it has been spent.

(iv) Planning Obligations Supplementary Planning Document (SPD) - provides

⁸ Planning Practice Guidance states that "...charging authorities should also consider linking a review of their charging schedule to any substantive review of the evidence base for the relevant Plan." The review of the CIL Charging Schedule for Wiltshire will be informed by the evidence gathered to support the review of the Wiltshire Local Plan.

16

⁷ The Community Infrastructure Levy (CIL) is a charge which local authorities in England and Wales are empowered, but not required, to charge on most types of new development in their area. CIL charges are based on simple formulae which relate the size of the charge to the size and character of the development paying it. The proceeds of the levy will be spent on infrastructure to support the development of the area.

detailed guidance on the application of Core Policy 3 of the Wiltshire Core Strategy. The SPD sets out how the Council will use section 106 planning obligations alongside other mechanisms for securing developer contributions towards infrastructure. **Adopted October 2016**. This SPD will be reviewed through the Local Plan Review to ensure conformity with emerging new policies and the Community Infrastructure Levy (Amendment) (England) (No. 2) Regulations 2019, which removed restrictions on the use of section 106 planning obligations.

Supporting the Wiltshire Housing Site Allocations DPD

- 4.2 The Trowbridge Bat Mitigation Strategy Supplementary Planning Document (SPD) (Adopted February 2020) has been prepared to support the implementation of the Wiltshire Housing Site Allocations Plan and the Wiltshire Core Strategy. It was adopted alongside the Site Allocations DPD and builds upon the advice set out in the 'Bat Special Area of Conservation (SAC) Planning Guidance for Wiltshire'.
- 4.3 The Trowbridge Bat Mitigation Strategy SPD is a strategy for considering the impacts of development in the Trowbridge area on the Bath and Bradford on Avon Bats SAC; and sets out an approach for mitigation to avoid significant adverse impacts on bats and qualifying features of the wider SAC. It does this by applying a precautionary approach to assessing development proposals at and around the town.
- 4.4 In addition to supporting the delivery of the Wiltshire Housing Site Allocations Plan the SPD provides a basis for assessing housing proposals brought forward in accordance with the Wiltshire Core Strategy, including those in neighbourhood plans as well as windfall development at the town and in surrounding parishes.
- 4.5 In line with existing planning policy, the SPD covers the period to 2026. It is intended that it will be reviewed as part of the preparation of the new Wiltshire Local Plan to ensure that future plan-led growth at and around the town do not lead to significant adverse effects on the integrity of the SAC.

Supporting the Wiltshire Local Plan Review

- 4.6 The Wiltshire Local Plan Review will present new policies and amend existing policies, where necessary, to bring them into line with the NPPF and current practice. It is proposed that in a number of policy areas specific guidance will be prepared to support implementation. At present it is intended to include:
 - (i) Wiltshire Green and Blue Infrastructure Strategy to set out a strategic Wiltshire-wide green and blue infrastructure network that will comprise of both new and existing green spaces; walking, cycling and horse riding routes; parks, recreational spaces and play areas; water courses and water bodies; areas of high biodiversity value; and access and wildlife corridors such as inland waterways and rivers. In progress. Consultation was undertaken

- September to October 2021.
- (ii) Affordable Housing Supplementary Planning Document to set out detailed guidance on the interpretation and implementation of affordable housing policies which will be amended as part of the Wiltshire Local Plan Review in response to changes in the definition of affordable housing included in the NPPF. In progress

Authority Monitoring Report

- 4.7 Authority Monitoring Reports (AMR) monitor and review how well the council has performed against the timetable set out in the LDS and any changes needed to maintain an up to date LDS. The role of the AMR is also to monitor the effectiveness of the policies included in each DPD.
- 4.8 The Localism Act removed the requirement to submit an AMR to the Secretary of State for approval; it does not contain provisions to remove the need for an AMR. It is now for each council to decide what should be included in their AMR while ensuring that they are prepared in accordance with legislation⁹. Wiltshire Council continues to produce monitoring data on an annual basis.

Governance and Risk assessment

4.9 Risk assessment will be undertaken during the LDS period by senior managers and will consider mitigation and contingency measures that may need to be implemented to ensure that sound DPDs are prepared and developed in a timely manner. The Council has put in place governance arrangements for the Local Plan to ensure its delivery through the Place Leadership Team. This provides overall leadership and direction for decision making in relation to plan and policy formulation; and to ensure that the project is delivered against the project scope, timescales, budgets and other identified constraints. The Place Leadership Team will also have responsibility to ensure adequate resources and to assign project priorities.

⁹ Letter to chief planning officers on preparation and monitoring of local plans, March 2011

APPENDIX A: Document Profiles

DEVELOPMENT PLANDOCUMENT PROFILES				
	Wiltshire Local Plan Review (2016-2036)			
Role and subject	of need for new homes (including market, affordable employment land over the period 2016-2036 and to p	The purpose of the review of the adopted Local Plan will be to assess the future levels of need for new homes (including market, affordable and specialist housing) ¹⁰ and employment land over the period 2016-2036 and to provide an appropriate basis for housing, employment land and infrastructure provision over that period.		
	It will involve considering if the existing adopted deverged relevant, identifying new site allocations relating to he with supporting services and infrastructure.			
	It will not be the purpose of the review to change or repolicies that remain in accordance with national policies sustainable development.			
	 The review will also include: targeted updating of existing Wiltshire Core Strategy development management policies to ensure their continued consistency with national policy; the introduction of further detailed development management policies as part of a review of the saved development management policies not replaced by the Wiltshire Core Strategy; and developing additional locally distinctive policies to plan positively for all town centres in Wiltshire consistent with national policy. 			
Geographical coverage	Wiltshire (excluding Swindon)	Wiltshire (excluding Swindon)		
Document type/status	Development plan document	Development plan document		
Chain of conformity	National policy	National policy		
·	Timetable			
Stage		Dates		
Initial consultation on the scope of plan		Commenced November 2017		
	including evidence gathering and informal consultation, with completed Qtr 1 2021)	Over the period Qtr 1 2018 to Qtr 3 2022		
Publication of plan for pre-submission consultation and preparation for submission following consultation		Qtr 4 2022 - Qtr 2 2023		
Submission to Secretary of State Qtr 2 2023				
Examination (including hearing and receipt of Inspector's report) Commencing Qtr 2 2023				
Adoption End Qtr 4 2023				

 $^{^{\}rm 10}$ A separate Development Plan Document will address Core Policy 47 'Meeting the needs of Gypsies and Travellers'

DEVELOPMENT PLANDOCUMENT PROFILES		
Gypsies and Travellers DPD		
Role and subject	This DPD will identify the future level of need for accommodation for Gypsy and Travellers, including travelling showpeople to 2036. It will identify sites to meet permanent and temporary accommodation needs and focus on Core Policy 47 'Meeting the needs of Gypsies and Travellers' of the Wiltshire Core Strategy.	
Geographical coverage	Wiltshire (excluding Swindon)	
Document type/status	Development plan document	
Chain of conformity	National policy	
Timetable		
Stage		Dates
Initial consultation on the scope of plan (took place alongside Local Plan Review consultation)		Qtr 1 2021
Plan preparation (including evidence gathering and informal consultation)		Qtr 2 2021 - Qtr 2 2022
Publication of plan for pre-submission consultation and preparation of plan for submission		Commencing Qtr 2 2022 - Qtr 4 2022
Submission to Secretary of State		Qtr 4 2022
Examination (including hearing and receipt of Inspector's report)		Commencing Qtr 4 2022
Adoption		Qtr 2 2023

GLOSSARY

A guide to the terminology used in this document

Authority Monitoring Report (AMR) - A report monitoring and reviewing how well the council has performed against the timetable set out in the LDS and any changes needed to maintain an up to date LDS. The role of the AMR is also to monitor the effectiveness of development plan document policies.

Community Infrastructure Levy (CIL) - A charge levied by the council on new development to fund the provision of infrastructure and wider community benefits. In order to charge the levy, the council must have an adopted CIL Charging Schedule.

Community Infrastructure Levy Charging Schedule - A document that sets out the council's schedule of charges on various forms of development. The Charging Schedule must be based upon a robust evidence base (linked to the Infrastructure Delivery Plan and robust viability assessments) and subjected to meaningful consultation. The Schedule is examined by an independently appointed assessor (generally the Planning Inspectorate); and if found sound, the council can then charge CIL.

Development Plan Document (DPD) - A document or documents setting out the council's planning policies and proposals. They are subject to community involvement, consultation and independent examination. A sustainability appraisal is required for each development plan document. The adopted development plan will include any Neighbourhood plan which have been formally made under the relevant legislation.

Gypsy and Traveller Accommodation Assessment (GTAA) - An assessment of the accommodation needs of gypsies and travellers.

Local Development Plan Document - The documents that set out planning policies for specific topics or areas, which make up the Local Development Plan.

Local Development Scheme (LDS) - A timetable for the preparation of local development documents.

Local Plan - Development plan document(s) setting out the spatial vision and strategic objectives for an area. All development plan documents collectively comprise the Local Plan.

National Planning Policy Framework - The National Planning Policy Framework was first published on 27 March 2012 and revised in July 2018, February 2019 and July 2021. The framework gives guidance to local councils in drawing up local plans and on making decisions on planning applications to deliver sustainable development.

Neighbourhood Planning - The Localism Act, which received Royal Assent on 15 November 2011, introduced new rights and powers to allow local communities to shape new development by coming together to prepare neighbourhood plans. Once adopted these plans become part of the Development Plan

Saved Plan - Under the Planning and Compulsory Purchase Act 2004, adopted Local Plans have the status of "saved plans" until they are replaced by local development documents.

Saved Policies - The Government has set out procedures for saving adopted local plan policies

beyond the period allowed in the Planning Act for saved Local Plans, until they have been replaced by policies in local development documents.

Spatial Planning - Includes economic, social and environmental issues as well as the physical aspects of location and land use.

Sustainability Appraisal (SA) - This is required under national legislation for emerging policy and include consideration of social and economic impacts as well as impacts on the environment. Wiltshire is producing a combined SA and Strategic Environmental Assessment (see below).

Statement of Community Involvement (SCI) - This is a document which sets out how the council will consult and involve the public at every stage in the production of the Local Development Framework. It also applies to major development control applications. The SCI is not a development plan document.

Strategic Environmental Assessment (SEA) - An appraisal of the impacts of policies and proposals on economic, social and environmental issues, required by European legislation. A combined SEA and Sustainability Appraisal is being undertaken for Wiltshire.

Supplementary Planning Document (SPD) - A Local Development Document which provides additional advice and information relating to specific policy or proposals in a Development Plan Document.